

Cartography by Hal Jespersen

GRANT RISING



Narrative by James R. Knight

Project Designer & Editor Dana Lombardy

Dust Jacket Cover Design By Rinck Heule

> Flag Illustrations By Mark J. Simmons

Book Layout By Tiffany Neuman and Lindsey Vroma

> Production Assistant Alicia Hathorne

Orders-of-Battle Design By Mark Schumann

Index By
Janice M. Sellers

Featuring Civil War Paintings By Keith Rocco



Maps © 2014, Hal Jespersen. Text © 2014, Lombardy Studios. Published by LombardyStudios.com

PUBLISHER'S PREFACE

"A picture is worth a thousand words."

- Napoleon Bonaparte

If the quote attributed to Napoleon above is correct, then a detailed map can tell an entire story. And the 46 maps in this book create much more than just another atlas of the American Civil War.

There are several things that make **Grant Rising** a different type of map book:

- New information not previously published in map form, including Grant's early life and his pre-Civil War career.
- In addition to the traditional use of red and blue to distinguish opposing sides, different tints of these colors differentiate commands—essential to understanding command relationships in complex battles.
- Different color tints also help distinguish multiple units of the same side, making the action easier to understand.
- Lavish color maps with a shaded relief provide an excellent way to understand the shape of the terrain.
- 3 orders-of-battle are coded to the same command colors on the maps.
- Strategic overview maps place regional operations and battles in context.
- Concise text is supported by quotations from the participants and observers of the era.
- This is both a great reference source and a compelling account of Ulysses S. Grant's remarkable story.

We are very grateful to Richard Bliss, Scott Pfeiffer, Cammon Randall, and Mark Schumann—and a special thanks to Dennis Donovan of The National Civil War Association (NCWA.org)—who all contributed to the entertaining videos and Kickstarter crowdfunding project that helped us finance this book. These videos can be viewed via the link to our Grant Rising Kickstarter page from the website www.grant-rising.com. We also want to acknowledge the expert assistance of Jimmy Jobe, retired Park Ranger at Fort Donelson National Battlefield, and Tom Parson, National Park Service Ranger at Corinth Civil War Interpretive Center and Shiloh National Military Park.

Hal Jespersen, Jim Knight, and I are pleased to present this book—the first of what we hope to be a unique series of studies that illustrate the military careers of several famous Civil War generals through maps, period illustrations, photographs, and memoirs.

– Dana Lombardy, Publisher

WITHOUT THE GENEROUS SUPPORT OF THE FOLLOWING PEOPLE, GRANT RISING WOULD NOT HAVE BEEN POSSIBLE.

Kenneth A. Balderrama
Brian Beirne
Vince Bellows
Graham Bird
Colonel Raymond K. Bluhm, Jr. USA (Ret.)
John Boswell
David W. Bowers
Jack F. Brown II
Robert T. Carty, Jr.
David Byron Cheever
Conrad L. Chuang

Tom Dalgliesh, Columbia Games Inc.

Katherine Aldridge

John Crispin

David M. P. Daly
Tara Drennen
Thomas Eugene Eaton Sr.
Chris Edwards
William L. Ekvall
Stephen Elliott
Hugh Gardner (Illuminations Presentations)
Robert I. Girardi
Michael Gornall
Bruce Harlick
Major Bill Harting USAF (Ret)
Marc Heyhoe
Ray Hosler

Matthew Philip Dalton

William J. Hupp
Eric S. Johnson
Bernard Kempinski
Andrew Kluessendorf
Anne Merritt
Jane Merritt
Mikhail Orlov
Seth Owen
Scott Paterra
John E. Pitcairn
Phillip A. Purcell
Michael J. Raymond
Allan Rothberg
John R. Scales

Mr. and Mrs. Kenneth B. Schumann
Eric Lee Smith
Gerald D. Swick
Paul Tevis
David Thorp
John Vahaly
Julian Wan
Jim York
Josh Young
Church of Tarkus, Minister General Jack Wells II

Gary H. Wishik

David M. Wohlstadter

Louisa Long Jaffe, LTC (ret) USAR/WAC, in memory of her great-grandfather, Thomas Wilson Long, a veteran of the Athens Guards, Co. K, 3rd GA Infantry Regiment

TABLE OF CONTENTS

Publisher's Preface iv	Federal Offensives: April–July 1862	
List of Supporters	Operations Around Corinth	54
Cartographer's Forewordvi	Grant Resumes Command	56
History of Grant's Careerviii	Confederate Advance to Shiloh	58
	Battle of Shiloh: April 6–7, 1862	
Author's Introduction	Confederate Order-of-Battle	60
Grant's Early Life	Federal Order-of-Battle	62
War With Mexico: 1846–1848	April 6, 1862: 5 a.m. to 9 a.m	64
Zachary Taylor's Column	April 6, 1862: 9 a.m. to 11 a.m	66
Winfield Scott's Column	April 6, 1862: 11 a.m. to 2:30 p.m	68
Grant's Life: 1848–1860	April 6, 1862: 2:30 p.m. to 4:30 p.m	
	April 6, 1862: 4:30 p.m. to 6:30 p.m	
THE CIVIL WAR	Lew Wallace's "Lost Division"	
1861–A Nation Divided	April 7, Morning	76
Command & Control in the West	April 7, End of Battle	78
Grant's Early Commands	Halleck Takes Corinth	
Operations in Southeastern Missouri	The South Strikes Back:	
The Army Builds a Navy	August-October 1862	82
Battle of Belmont: November 7, 1861	Confederate Offensives in the West	84
Morning	Federal Advance on Iuka	86
Afternoon	Battle of Iuka: September 19, 1862	88
Retreat	Confederate Advance to Corinth	90
The South Invaded: January–March 1862	Battle of Corinth: October 3-4, 1862	
Grant's Lieutenants	Orders-of-Battle	92
Western Theater: Early 1862	Day 1	94
Grant Moves South	Day 2	96
Battle of Fort Henry: February 6, 1862	Confederate Retreat From Corinth	98
Gunboat Raid	Stalemate-End of 1862	
Advance to Fort Donelson	Grant's Vicksburg Offensive Foiled	. 102
Battle of Fort Donelson:	Federal Communications Breakdown	
February 13–16, 1862	Battle of Chickasaw Bayou:	
Initial Plans Go Awry	December 27–29, 1862	. 106
Orders-of-Battle	Summary–The Rise of Grant	. 108
Confederate Breakout		
Federal Counterattack	Notes About Sources	. 109
Surrender 50	Bibliography	. 110
	Index	

"I was no clerk, nor had I any capacity to become one."

Colonel Ulysses S. Grant

three months had just been published and Grant, because of his military experience, was in the area west of Cape Girardeau and on September 3 set up his headquarters in Cairo, asked to preside over a patriotic gathering to raise a company of men from the community. Grant agreed to help organize and train the unit and see it properly mustered in at Springfield, but declined an offer to command the company. He had already been a cap-

tain. With the new war beginning, he decided to accept nothing less than a colonel's commission and command of a regiment.

Grant took the new company to the Illinois state capital but was not offered a regiment as he hoped. He was, however, asked by Governor Yates to stay and assist in mustering in other Illinois units as they arrived. This Grant agreed to do, but it was frustrating to him to see regiments given to other men with political connections but no military experience while he worked in an office. Having been a quartermaster, he was familiar with army paperwork, but "I was no clerk," he would later say.1

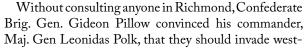
In the middle of June, Grant finally got his first comdays, crossed the river and camped at Palmyra, Missouri.

Not long after arriving in eastern Missouri, Grant was ordered to break up a Confederate camp about 25 miles away. He arrived with his regiment only to find that the rebels had fled at his approach. That, Grant later wrote, taught him an important lesson. "It occurred to me at once that Harris [the Confederate commander] had been as much afraid of me as I had been of him. This was a view of the question I had never taken before; but it was one I never forgot afterwards."2

In early August, Grant read in a St. Louis newspaper that he had been made a brigadier general of volunteers. This was partly the work of the congressman from Grant's

fter seven years as a civilian, Ulysses S. Grant's military career began again district around Galena. Well connected with the Lincoln administration, Representative in April 1861—if only as only a civilian advisor at first—at a town meeting Elihu Benjamin Washburne would become Grant's defender in the political battles in Lin Galena, Illinois. President Lincoln's call for 75,000 volunteers to serve for Washington throughout the war. Newly promoted Brig. Gen. Grant spent most of August Illinois, as commander of the District of Southeastern Missouri. He arrived just as things got interesting in Kentucky.

By the middle of June, U.S. Army troops had evicted the elected governor and the pro-Confederate legislature and controlled the state government and much of Missouri. Kentucky, however, continued to serve as an important defensive barrier for the Confederates. As long as it remained officially neutral, Kentucky essentially guarded the entire state of Tennessee by keeping U.S. Army forces north of the Ohio River. Nobody in Richmond, Virginia—the Confederacy's new capital—wanted to see this situation changed until they were ready. Unfortunately, two of their generals would demolish the Kentucky buffer.



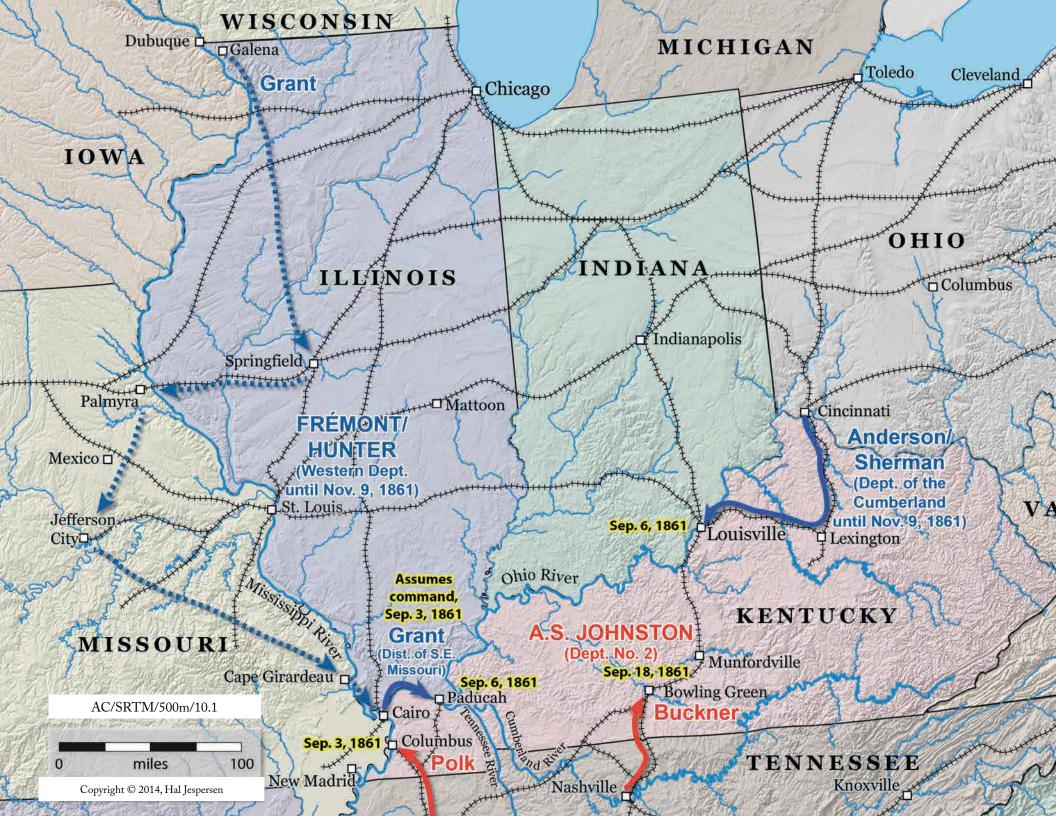
mand. The 21st Illinois, which Grant mustered in at Mattoon, refused to go into service ern Kentucky. By September 3, Pillow had troops and artillery sitting on the bluffs overwith their assigned colonel and Grant was sent to replace him. Where their former com- looking the Mississippi River at Columbus. Kentucky's neutrality was ended. Word of the mander had been flamboyantly hopeless as a leader, Colonel Grant was calm, understated, Confederate capture of Columbus came to Grant at Cairo the next day. Within 36 hours, and professional. Discipline was restored and the 21st began to shape up nicely. On July without orders, he commandeered several riverboats and moved two infantry regiments 3, Grant and his regiment marched west toward the Mississippi River and, within a few and an artillery battery up the Ohio River and occupied Paducah, Kentucky, at the mouth of the Tennessee River.

> Along with Grant's move to Paducah, Brig. Gen. Robert Anderson also crossed the Kentucky state line from Cincinnati and occupied Louisville. Twelve days later, Gen. Albert Sidney Johnston, the new Confederate department commander, sent troops north from Nashville and occupied Bowling Green. Kentucky became a battleground, just like Missouri, but major operations would not occur for the next five months.

Federal volunteers training to become soldiers. HW

¹ Grant, Memoirs, vol. 1, 134.

² Grant, Memoirs, vol. 1, 164.



THE ARMY BUILDS A NAVY

"Despite continuing confusion and contention over which service would supply and pay the officers (the navy) and crew (the army), and provide the ordnance and fittings for the boats (both), this hybrid fleet soon achieved an extraordinary record on the western rivers. This success was owing mainly to the personalities and leadership qualities of two men: Andrew H. Foote and Ulysses S. Grant."

James M. McPherson¹

Mississippi River showed that strategic operations in the West would be dom-federates had nothing on the rivers that could match them. inated by four major rivers—the Ohio, Cumberland, Tennessee, and Mississipbuilding forts to control the Tennessee and the Cumberland at the Tennessee state line, and their capture of Columbus, Kentucky, enabled Confederate military forces to effectively block traffic on the Mississippi about 20 miles below Cairo, Illinois. To counter this, the U.S. Army began building a navy.

Barely a month after hostilities began, the U.S. Navy sent Captain John Rodgers (sometimes spelled Rogers) to Cincinnati, Ohio, to assist Maj. Gen. George McClellan in buying and converting commercial riverboats into gunboats. Rodgers quickly found three suitable boats and sent the contract to the Navy Department. He then received the following message:

The Department can not recognize or sanction any contract for boats. They are not wanted for naval purposes. If they are required for the Army, those whose business and duty it is to procure them will make requisitions on the War Department. ²

The message was clear—the Navy would not pay for Army gunboats.

By August, the Conestoga, the Tyler, and the Lexington were purchased with Army money, converted, and moved down river to Cairo. Along with these "timberclad" wooden gunboats—called that because of their added thick oak "armor" designed to protect the crews from small arms fire—there were a large number of other commercial craft sitting idle because the war had interrupted traffic down the Mississippi. These unarmed civilian riverboats could be pressed into service as cargo and troop transports. It was this ad hoc "Brown Water" fleet that enabled Grant to move so quickly to take Paducah in early September.

While all this was going on, the U.S. Army's next generation nautical weapon was under construction. In early August, The War Department awarded a contract to James B. Eads of St. Louis to build seven ironclad gunboats, designed by naval architect Samuel M. Pook. With their low silhouette and shell-like superstructure, they came to be called "Pook's Turtles." They were designated "City Class" boats and named after the towns along the Ohio and Mississippi.

Building these gunboats was a massive undertaking. A City Class boat was 175 feet long, 51 feet wide, carried 13 guns and 240,000 pounds of iron armor, and displaced 512 tons. Designed to operate on the shallow inland rivers, they drew only six feet of water, could travel at about six knots, and burned a ton of coal per hour. Building these seven ironclads required 35 boilers, 21 steam engines, 18 million feet of white oak lumber, and 800 tons of iron plating. In an early example of what the manufacturing might of the

ne look at a map of the country between the Appalachian Mountains and the North could do, the first of these boats would be in combat in just five months. The Con-

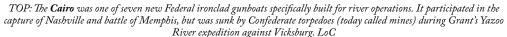
With this new project underway, the Navy sent one of its most experienced officers to pi—and their tributaries. By early September 1861, the Confederates were already busy oversee it. When the war began, Captain (later Flag Officer) Andrew Hull Foote was in charge of the Brooklyn Navy Yard. On August 30 he was ordered to St. Louis and given command of what was called "Naval operations upon the Western waters." 4 With thirty-nine years of service all over the world, Foote was a sailor's sailor. He would see the City Class project to completion and take the first boats into combat in early February. Foote would also be a strong supporter of Grant's offensives during the coming Federal campaigns when his fleet of gunboats and transports provided mobility, firepower, and a lifeline of supplies and reinforcements.


> The crews for the gunboats came from river men who knew boats and soldiers who could service the guns. To command them, however, Foote brought in professional naval officers: Lt. Cmdr. Seth L. Phelps commanded the Conestoga; Cmdr. Henry Walke the Tyler, and Cmdr. Roger M. Stembel the Lexington. The Tyler and the Lexington escorted Grant's force to Belmont and Phelps in the Conestoga made reconnaissance trips up the Cumberland and the Tennessee, almost within sight of both Confederate forts. Finally there was the Essex, commanded by Cmdr. William "Dirty Bill" Porter. It was a hybrid—at first a timberclad gunboat, but later refitted with iron armor.

> The seven City Class ironclad boats were crewed when they were commissioned, beginning in January. At the beginning of November 1861 the U.S. Army's "Brown Water Navy" timberclads were masters of the Ohio and Mississippi, down to Columbus, Kentucky, and of the Tennessee and Cumberland up to Fort Henry and Fort Donelson.

- 1 James M. McPherson, War on the Waters: The Union and Confederate Navies, 1861–1865 (Chapel Hill: University of North Carolina Press, 2012), 71-72.
- Commander Rodgers's orders, reprimand, and correspondence can be found in U.S. War Department, The War of the Rebellion: A Compilation of the Official Records of the Union and Confederate Navies (Washington, D.C.: Government Printing Office, 1908), series 1, vol. 22, 280-285. Hereafter OR-N.
- Kendall D. Gott, Where the South Lost the War (Mechanicsburg, PA: Stackpole Books, 2003), 23-28.
- 4 Foote's orders are found in OR-N series 1, vol. 22







LEFT: U.S. Navy Captain (later Commodore) John Rodgers converted civilian riverboats to military use but the Army had to pay for them. LoC RIGHT: In addition to the five City Class ironclad gunboats listed in the Western Flotilla that attacked Forts Henry and Donelson, the Cairo and Mound City fought at Island Number 10 and in the Vicksburg campaign. The Essex was initially a modified timberclad gunboat called the New Era and was refitted as an ironclad gunboat and renamed in late 1861.

WESTERN FLOTILLA AT HENRY AND DONELSON

Flag Officer Andrew H. Foote (w)

USS St. Louis
(ironclad)
Lieutenant
Leonard Paulding

USS *Carondelet* (ironclad) Commander Henry Walke

USS Lousiville (ironclad) Commander Benjamin M. Dove

USS *Pittsburgh*(ironclad)
Lieutenant
Egbert Thompson

USS *Tyler*(timberclad)
Lieutenant Commander
William Gwin

USS Conestoga (timberclad) Lieutenant Commander Seth L. Phelps

USS Lexington (timberclad) Lieutenant James W. Shirk

> USS Essex (ironclad) Commander William Porter

USS *Cincinnati* (ironclad) Commander Roger N. Stembel

Notes

USS *Lexington*, USS *Essex*, and USS *Cincinnati* fought only at Fort Henry.

THE SOUTH INVADED

JANUARY-MARCH 1862

"If General McClellan does not want to use the army, I would like to borrow it for a time."

Abraham Lincoln, January 10, 18621

lthough most of Missouri, Kentucky, and part of western Virginia were secured Maj. Gen. Earl Van Dorn's Confederates at Pea Ridge in northwest Arkansas. for the USA, and important Federal outposts along the South's coastline estabstates in the first eight months of the Civil War. The South appeared secure behind a de-

Gap and across southern Kentucky to the Mississippi River, then across northern Arkansas to Indian Territory—more than 1,000 miles. To win the war, Federal forces had to break through that line and conquer the CSA. At the beginning of 1862, President Lincoln was determined to go on the offensive—and it would start in spectacular fashion in the West.

One area of the South was of special interest for Lincoln. Eastern Tennessee was pro-Union in sentiment and appealed to Washington for aid from the suppression of its population by the Confederate government. From the time Brig. Gen. Don Carlos Buell took command of the Department of the Ohio in Louisville in November, Lincoln pressed for a movement toward the Cumberland Gap in Kentucky, and, finally in early January, he got it.

On January 19, a Federal force of about 4,000 men under Brig. Gen. George H. Thomas met a slightly larger Confederate force under Maj. Gen. George B. Crittenden and Brig. Gen. Felix K. Zollicoffer at Mill Springs, Kentucky. During the battle, Zollicoffer was killed and the Confederates pushed back over the Cumberland River and scattered into the Kentucky wilderness. Mill Springs was the first significant U.S. victory since the humiliating defeats at Bull Run and Ball's Bluff.

From his Department of the Mississippi River. On April 24, he Halleck put two offensives in motion. On February 6, a 15,000-man force under Grant ran 13 warships past Forts Jackson and St. Phillip and on April 29 New Orleans—the and a gunboat fleet under Andrew Hull Foote moved south. Foote took Fort Henry on the Tennessee River and ten days later, Fort Donelson on the Cumberland River fell to Grant. The entire Confederate line in southern Kentucky collapsed—in only ten days, Ulysses S. Grant and his command had redrawn the strategic map of much of the Western Theater. On February 24, Nashville surrendered to Buell's troops without a fight, and, on March 7 and 8, in Halleck's other offensive, Maj. Gen. Samuel R. Curtis's Federal forces defeated

On the Atlantic coast, combined Army and Navy operations in North Carolina cap-Lished, Lincoln's armies made no successful incursion into the eleven Confederate tured Roanoke Island on February 8 and New Bern on March 14. All of these Federal victories were hailed in the North's newspapers, and political pressure finally motivated fensive line that ran from northern Virginia across the Appalachians to the Cumberland Maj. Gen. George McClellan to start the long-anticipated Federal offensive in the East.

> McClellan's plan was to move a 120,000-man army from Washington down the Potomac River, across the Chesapeake Bay, and land them at Fort Monroe near Hampton, Virginia. Before that could be done, however, a historic naval battle was fought.

On March 8, several U.S. warships moored in Hampton Roads were attacked by the new Confederate ironclad gunboat CSS Virginia (converted from the captured USS Merrimack) and one Federal ship was sunk and another burned. The next morning, the Virginia returned to wreak more havoc among the Federal blockade ships, but it was met by a new U.S. ironclad, the USS Monitor, which had arrived in the night. After four hours, the world's first combat between ironclad ships ended in a draw, neither one being able to sink the other.

The day following the USS Monitor and CSS Virginia duel, McClellan's immense fleet set off down the Potomac and, by March 17, the troops landed near Fort Monroe. McClellan commanded by far the largest army ever assembled in North America and was only 70 miles from the Confederate capital of Richmond.

While this was going on in Virginia, the U.S. Navy was also at work in the Gulf of Mexico. In early April, Flag Officer David

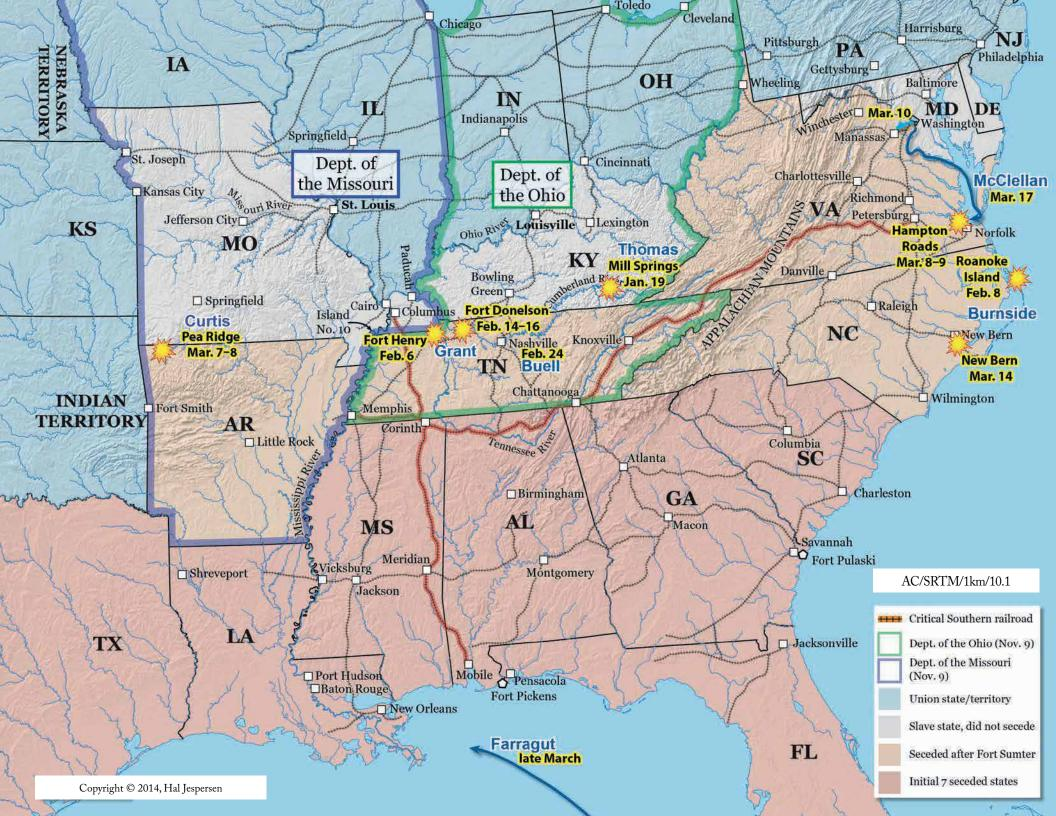
largest city in the South—surrendered.

In the first months of 1862, Federal forces launched successful attacks against many areas of the South. Several U.S. commanders received national recognition for the roles they played—and one of those leaders was Ulysses S. Grant.



Grant would rise to national prominence after his victory at Fort Donelson. Lacking an image of the general, Harper's Weekly created this one for its readers. HW

Quote from Don E. Fehrenbacher and Virginia Fehrenbacher, eds, Recollected Words of Abraham Lincoln (Stanford: Stanford University Press, 1996), 332.



WESTERN THEATER

EARLY 1862

"Strategy and tactics are the business of the General commanding the department."

Maj. Gen. Henry W. Halleck to Brig. Gen. Ulysses S. Grant¹

s 1862 opened in the West, the strategic situation had changed little during the and Don Carlos Buell became head of the Department of the Ohio in Louisville. Both Donelson and Henry in Tennessee, and on to Columbus, Kentucky, on the Mississippi tary of War Edwin McMasters Stanton and President Lincoln. River. Opposing him were the Federal forces headquartered at Cairo, Paducah, and Louisville. Many small units of both armies operated all along this line, raiding and reconnoi- other and act in concert, but Halleck mostly complained about the poor quality of his tering in search of information about the enemy.

Accurate numbers on the enemy's strength was essential for planning purposes, but this vital information was often unknown and routinely overestimated by both sides—sometimes by wide margins. At the beginning of 1862, Johnston officially had on paper almost 70,000 Confederate soldiers as shown in the areas of Tennessee and Kentucky on the map, but they were spread out over a wide area and could not easily reinforce one another. Some of these Confederate soldiers also were not armed, and, although on the rolls, were not present for duty.2

Since September, Johnston made sure that erroneous

and inflated reports about his forces made their way across the lines to the Federals. Dedisaster. Halleck dismissed Grant's ideas, was disrespectful, and sent him away. spite Johnston's disinformation campaign, in January Don Carlos Buell estimated Confederate strength in central and western Kentucky and western Tennessee at 80,000—just slightly higher than the actual number of 68,700 identified on this map. Johnston, however, believed that Buell's strength alone was about 80,000 men when in reality Buell's effectives were closer to half that number.

When Federal forces began their offensives in late January and early February, they used most of Buell's men and about 15,000 of Grant's command from Cairo. Even if Johnston had known that the exact numbers of Federals he was initially facing were actually fewer than his department's total paper strength, he still faced a dilemma. Threats to the river forts by Grant and to Bowling Green by Buell had to be met, but were there additional Federal attacks coming? Johnston could not defend everywhere, but after Fort Henry fell, Johnston's positions in southern Kentucky were untenable. More Confederate troops rushed to hold Fort Donelson and protect Johnston's withdrawal across the Cumberland River.

At least Johnston did not have to deal with a divided command structure. In November 1861 Henry W. Halleck took command of the Department of the Missouri at St. Louis

past four months. Albert Sidney Johnston's line extended across southern Ken-men were West Point graduates who served in the pre-war army. Their immediate boss Ltucky, from the Cumberland Gap in the east, through Bowling Green, to Forts was George B. McClellan, the army's commanding general. They also answered to Secre-

Stanton and Lincoln sent instructions for Halleck and Buell to communicate with each

troops and listed the many problems he faced in Missouri. After several months, all Halleck could report to Stanton and Lincoln was that "I know nothing of General Buell's intended operations."3

Halleck was also prodded to move by his subordinates, including Ulysses S. Grant. Halleck did not appreciate receiving advice from a subordinate (hence the quote above from Halleck to Grant), but Halleck finally gave Grant permission to visit him in St. Louis. Grant outlined his desire to move up the Tennessee and Cumberland Rivers—exactly the plan that Halleck envisioned for a major offensive. Unfortunately, the meeting in St. Louis was a

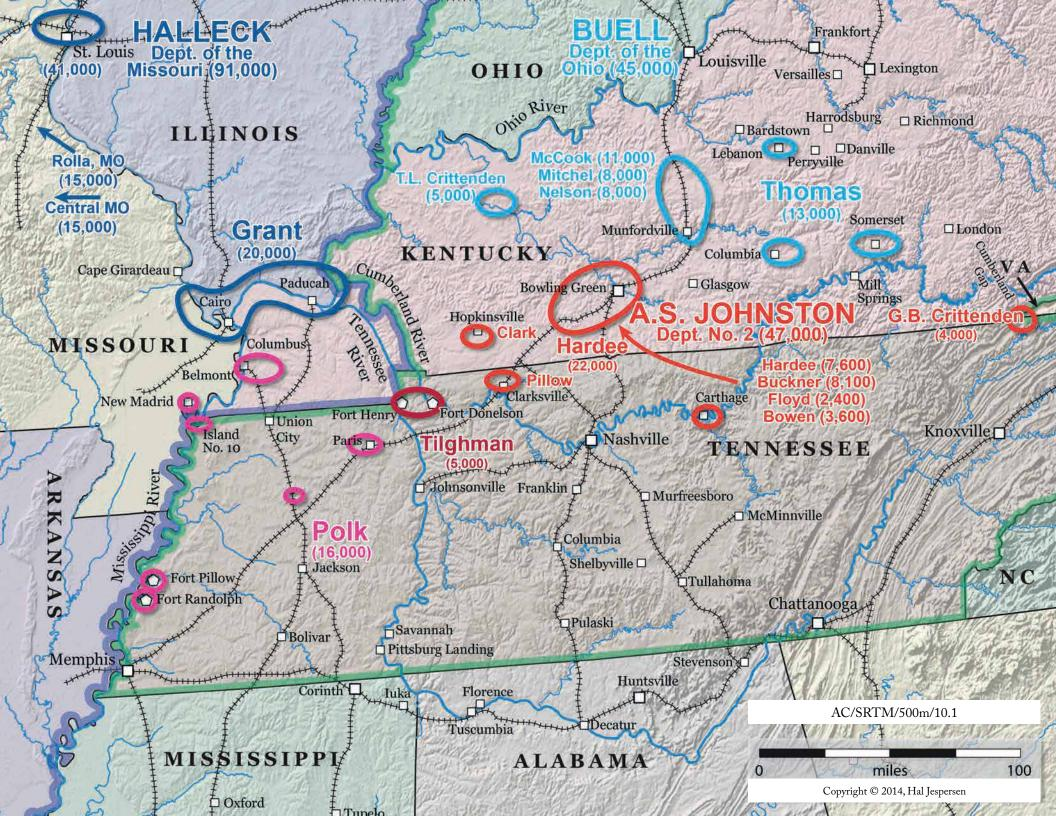


Federal troops guard the Ohio River at their base in Cairo, Illinois. HW

Halleck did not know Grant personally before their meeting, but he was unimpressed with Grant's unkempt appearance and suspicious of unfounded rumors that Grant had a drinking problem. As he would prove many times again in the future on the battlefield, Grant did not admit defeat to Halleck's rebuff. Grant asked the commander of his "brown water navy" Andrew Foote to lobby Halleck for the move against the two Confederate forts, and this pressure, along with Lincoln's growing impatience and a surprise telegram, finally persuaded Halleck to give Grant authorization to advance.

The long-awaited Federal offensive in the West now began, although Buell and Halleck did very little to cooperate or support one another's forces.

- 1 Jack Hurst, Men of Fire (New York: Basic Books, 2007), 98.
- 2 Benjamin Franklin Cooling, Forts Henry and Donelson: the Key to the Confederate Heartland (Knoxville: University of Tennessee Press, 1987), 40.
- 3 John F. Marszalek, Commander of All Lincoln's Armies: A Life of General Henry W. Halleck (Cambridge, MA: The Belknap Press of Harvard University Press, 2004), 115.





10TH

TENNESSEE



FORT DONELSON ARMY OF CENTRAL KENTUCKY

Brigadier General Simon B. Buckner (February 16) Brigadier General John B. Floyd (February 13–16) Brigadier General Gideon J. Pillow (February 9–13) Brigadier General Bushrod R. Johnson (February 9)

18TH TENNESSEE BATTLE FLAG



32ND TENNESSEE BATTLE FLAG



Right Wing: Brigadier General Simon B. Buckner

32*

Left Wing: Brigadier General Bushrod R. Johnson***

1st Brigade

Colonel Adolphus Heiman

> 27th Alabama 10th Tennessee 42nd Tennessee 48th Tennessee 51st Tennessee* 53rd Tennessee

2nd Brigade

Colonel Thomas J. Davidson Colonel John M. Simonton Colonel John Gregg

8th Kentucky 1st Mississippi 23rd (Previously 3rd) Mississippi 7th Texas

3rd Brigade

Colonel Joseph Drake

26th Alabama (two companies) 15th Arkansas 4th Mississippi

4th Brigade

(Fort Donelson garrison)
Colonel
John W. Head
Colonel
James E. Bailey

30th Tennessee 49th Tennessee 50th Tennessee 1st Tennessee Battalion P. K. Stankiewicz's (Taylor's) Tennessee Battery

2nd Brigade

(attached to 3rd Brigade)

2nd Kentucky 14th Mississippi 41st Tennessee

3rd Brigade

Colonel John C. Brown

> 3rd Tennessee 18th Tennessee 32nd Tennessee

5th Brigade

Colonel Gabriel C. Wharton

> 51st Virginia 56th Virginia

6th Brigade

Colonel John McCausland

> 36th Virginia 50th Virginia

7th Brigade

Colonel William E. Baldwin

> 20th Mississippi 26th Mississippi 26th Tennessee

Cavalry Brigade

Lieutenant Colonel Nathan B. Forrest

3rd Tennessee 9th Tennessee Battalion Cos. D/G/K, 1st Kentucky Melton's Kentucky Cos. E/F, 11th Tennessee

Artillery Units

Culbertson's Tennessee Batttery French's Virginia Battery Grave's (Cumberland) Kentucky Battery Green's Kentucky Battery Guy's (Goochland) Virginia Battery Jackson's Virginia Battery Maney's Tennessee Battery Parker's Battery** Porter's Tennessee Battery Ross's (Maury's) Tennessee Battery

BATTLE OF FORT DONELSON • FEBRUARY 11-16, 1862



34-STAR UNITED STATES NATIONAL FLAG

Notes

(w) by the name of an officer indicates that he was wounded.

When new, Federal regimental battle flags appeared like the 20th Ohio (above far right). After months of campaigning, most flags faded to the appearance of the 31st Illinois (above).

*51st Tennessee under-strength and its few men served with artillery units at Donelson.

**State unknown. This unit had no guns, and used Ross's guns when those men went to serve the water batteries.

***Brigadier General Gideon J. Pillow in command as of February 15.

† These two Federal units were also noted as "not brigaded."

Birge's regiment of Western Sharpshooters fought at Donelson and Shiloh, and were Missouri renamed 14th (West-ern Sharpshooters) by the battle of Corinth.

Italicized Confederate units fought at both Fort Henry and Fort Donelson.

31st Illinos BATTLE FLAG





ARMY IN THE FIELD DISTRICT OF CAIRO

Brigadier General Ulysses S. Grant





1st Division: Brigadier General John A. McClernand

1st Brigade

Colonel Richard J. Oglesby

8th Illinois 18th Illinois 29th Illinois 30th Illinois 31st Illinois Batteries D/E, 2nd Illinois Light Artillery Cos. A/B, 2nd Illinois Cavalry Co. C. 2nd United States Cavalry Co. I, 4th United States Cavalry Carmichael's Illinois Cavalry Co. Dollins's Illinois Cavalry Co. O'Hartnett's Illinois Cavalry Co. Stewart's Illinois Cavalry Co.

2nd Brigade

Colonel William H. L. Wallace

11th Illinois 20th Illinois 45th Illinois 48th Illinois Battery B (Taylor's), 1st Illinois Light Artillery Battery D (McAlister's), 1st Illinois Light Artillery 4th Illinois Cavalry

3rd Brigade

Colonel William R. Morrison (w) Colonel Leonard F. Ross

> 17th Illinois 49th Illinois

3rd Division: Brigadier General Lew Wallace

1st Brigade

Colonel Charles Cruft

31st Indiana 44th Indiana 17th Kentucky 25th Kentucky

2nd Brigade

(attached to 3rd Brigade)

46th Illinois 57th Illinois 58th Illinois 20th Ohio (in reserve)

3rd Brigade

Colonel John M. Thayer

1st Nebraska 58th Ohio 68th Ohio 76th Ohio Company A, 32nd Illinois† Battery A, 1st Illinois Light Artillery#

2nd Division: Brigadier General Charles F. Smith

1st Brigade

Colonel John McArthur

> 9th Illinois 12th Illinois 41st Illinois

3rd Brigade

Colonel John Cook

7th Illinois 50th Illinois 52nd Indiana (fought under Lauman) 12th Iowa 13th Missouri Batteries D/H/K, 1st Missouri Light Artillery

4th Brigade

Colonel Jacob G. Lauman

2nd Iowa 7th Iowa 14th Iowa 25th Indiana Birge's Western Sharpshooters#

5th Brigade

Colonel Morgan L. Smith

> 11th Indiana 8th Missouri

District of Cairo Rear Guard

(did not participate in the Fort Donelson campaign) Cairo, Illinois

Bird's Point, Missouri

4th Brigade, 1st Division:

Colonel James D. Morgan

> 10th Illinois 16th Illinois 22nd Illinois

Brigade:

Brigadier General Eleazer A. Paine

51st Illinois, four artillery batteries

BATTLE OF FORT DONELSON

February 15, 1862: Confederate Breakout

"When I left the National line ... I had no idea that there would be any engagement on land unless I brought it on myself."

Brig. Gen. Ulysses S. Grant, on the morning of February 15, 18621

gunboats would silence the water batteries, control the river, and prevent a Confederate escape by steamboats. Instead, the Federal gunboats were badly shot up and retreated.

Now, in the cold early morning light of Saturday, February 15, Grant and some of his staff set out from his headquarters to the river landing to confer with Flag Officer Foote,

who had been wounded during the gunboat battle and was confined to his flagship. Grant left orders for his three division commanders to hold their positions and not to bring on any action until he returned. As they were leaving, scattered firing could be heard to the southeast, but Grant was not concerned. The same thing had happened the last two mornings, and this sounded no different.2

Grant's plan wasn't the only one that failed on the 14th. The Confederate aborted breakout attempt got a late start and then turned back before the Federal troops even noticed. That night, the Confederate generals decided to try

again, but this time to start at sunup. In the frigid darkness, Buckner moved his division of two brigades from the right to the center, leaving only Col. John W. Head's 30th Tennessee Regiment to hold the earthworks in front of C. F. Smith's Federal division. Gideon Pillow, meanwhile, formed up five brigades on the Confederate far left in Dover. Just after sunup—and just as Grant was leaving for the steamboat landing—the Confederate attack began.

John McClernand's division held the Federal right that morning, but the prior evening a brigade under Col. John McArthur had been detached from Smith's division and sent to help extend the Federal far right flank. Not sure exactly where they were, McArthur led his men through the darkness and into position just to the right of Richard Oglesby's brigade. It would be one of McArthur's regiments—Col. Isaac Pugh's 41st Illinois—that took the first blow the next morning.

Gideon Pillow had many detractors, but he was no coward and he knew how to inspire men on the field.³ He came out of his lines with 14 regiments—at least 8,000 men—and proceeded to batter McClernand's division. McArthur's brigade was hit first but soon Rich-

ebruary 14—Valentine's Day—had not gone well for Grant. He had hoped that the ard Oglesby's brigade was engaged as well. Within an hour, both were giving ground and the Federal line began to fold back. Sweeping around the Confederate left, Nathan Bedford Forrest led the cavalry in attacking targets of opportunity on the Federal flanks. He would have two horses shot from under him and find 15 bullet holes in his overcoat after the battle.⁴

By mid morning, McClernand's division was in trouble and requests for help to head-

quarters went unanswered because Grant was still absent. Finally, McClernand appealed directly to Lew Wallace and his new division for help. Wallace sent a brigade with five regiments under Col. Charles Cruft that slowed but did not stop the retreat. Buckner now launched an attack from the Confederate earthworks against the flanks of Oglesby's and W. H. L. Wallace's brigades. Several Federal regiments were out of ammunition and McClernand's division was coming apart.

By noon, the Federal right had been rolled back for over a mile and McClernand's division

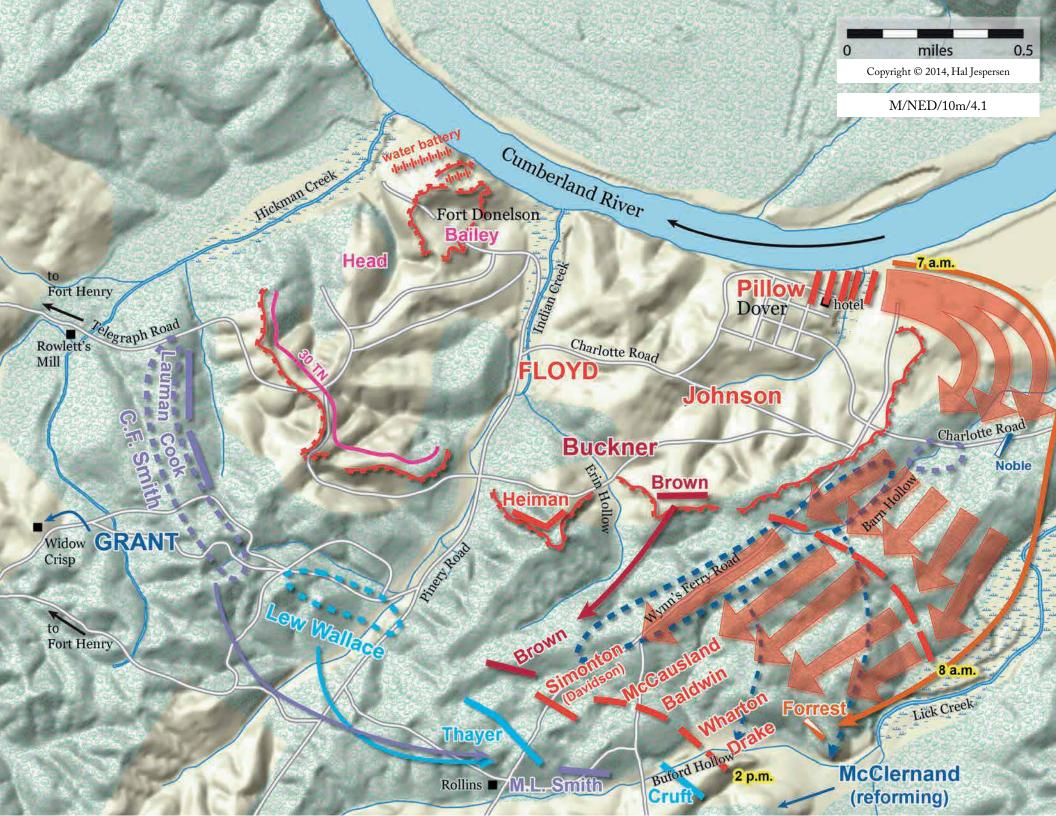
was badly disorganized. Lew Wallace finally stopped the Confederate advance by moving the rest of his division—eight regiments—to block the Wynn's Ferry Road. Other units began to form on this line and Wallace turned back three Confederate assaults. By 2 p.m., the Federal retreat finally stopped.

Pillow was all over the field that morning, rallying his troops and pressing the attack. His attack had shattered the right wing of the Federal army and opened the way for the garrison's escape. He seemed on the verge of a great victory but then two things happened. First, Gideon Pillow made a disastrous decision, and second, Ulysses S. Grant arrived on the field.



Taylor's and McAlister's artillery-Batteries B and D, 1st Illinois Light Artillerytried to stop the Confederate breakout from Fort Donelson. Nathan Bedford Forrest led a charge that captured Battery D. HW

- Grant, Memoirs, vol. 1, 204.
- Gott, Where the South Lost the War, 194.
- Pillow's reputation as an erratic and pompous amateur soldier went back to his service in Mexico. He and Simon Buckner were also personal and political enemies. After the surrender, Buckner told Grant that Pillow feared being taken prisoner more than anything. Grant supposedly replied: "Oh, if I had got him, I'd let him go again. He will do us more good commanding you fellows." Cooling, Forts Henry and Donelson, 212.
- Hurst, Men of Fire, 293.



BATTLE OF SHILOH

April 6, 1862: 11 a.m. to 2:30 p.m.

"We are in for it now!"

Colonel James Tuttle, commanding the 1st Brigade, 2nd Division, Army of the Tennessee1

y mid day, Albert Sidney Johnston's entire army was engaged or approaching the from Pittsburg Landing, he must either break through here or turn this eastern end of the front line, which was more than four miles long. Sherman's and McClernand's second line had broken and the Federal right was falling back again. A desperate Federal counterattack² temporarily stalled the attackers. Fresh Confederate troops arrived and some began to sweep around the Federal right flank. The decimated remains of Sherman's and McClernand's divisions fell back into Jones and Sowell Fields.

On the Confederate right, Chalmers and Jackson's brigades routed David Stuart's small

brigade.³ Two brigades from Breckinridge's reserve had come up and were forcing Hurlbut's two brigades back through a peach orchard to the north edge of Sarah Bell's old cotton field. Here, however, the Federal line began to stiffen.

John McArthur's brigade had been sent by W. H. L. Wallace and fell in on Hurlbut's left on the east side of the Hamburg-Savannah Road, opposite a small pond and the beginning of the old wagon road. To Hurlbut's right, Prentiss had managed to rally about 1,200 men from his destroyed division. Wallace's other two brigades extended on Prentiss's right. Just over 10,000 men and 33 artillery pieces held this center and left of the Federal line which came to be called the "Hornet's Nest" (also sometimes spelled Hornets').4

Grant, with a crutch strapped to his saddle, was moving across the battlefield, visiting each of his division commanders in turn

and encouraging them to hold firm. Help was on the way, he told them. Not long after at Crump's Landing, four miles to the north, to bring his 7,500-man division down to Pittsburg Landing.5

The Confederate commander was also roaming the battlefield. Unlike Grant, Albert Sidney Johnston had the luxury of a second-in-command, P. G. T. Beauregard, who initially remained some distance in the rear, performing many of the necessary administrative duties for the army, which left Johnston at liberty to go to the front.

As the Confederate line advanced, Beauregard moved his command post forward and attempted to rally hundreds of troops who were stragglers or malingerers. Beauregard also helped direct the fight on the Confederate left, which involved Hardee's and part of Polk's corps. Johnston directed the Confederate right, with Bragg's corps and two of Breckinridge's three brigades. To accomplish his goal of forcing the Federal forces away

Hornet's Nest line from the river.

By noon, Johnston and his staff were watching as Breckinridge's troops began their assault through the Peach Orchard against Hurlbut and Prentiss's line, only to be thrown back. For the next two hours, several more attempts were made, but all failed to break the Federal line. By 2 p.m., Breckinridge was unable to rally his men for another try, so Johnston led them himself, at least part of the way. A few minutes later, Tennessee

> Governor Isham Harris, serving as an aide, returned from delivering a message and found Johnston and his staff on a slight rise, about 300 yards from the Federal line, observing the action. Johnston suddenly began to sway in his saddle and Harris and his aides realized the general had been wounded.

> Johnston's staff moved him down into a sheltered area and began frantically searching for the wound since the general's personal physician had been left behind to care for some wounded men. Johnston was hit just below his right knee, with the bullet tearing an artery. His high riding boots partially concealed the wound. No one thought to apply a tourniquet, which the general carried in his pocket, and within minutes, Albert Sidney Johnston bled to death.6 He remains to this day the highest-ranking American soldier ever killed in action.



The Confederate's initial surge at Shiloh was stopped at a position nicknamed the "Hornet's Nest" because of the intense volume of fire coming from this new Federal defense line. B&L

By 2:30 p.m., sporadic fighting raged all along the line, as the Confederate left pushed he arrived that morning, Grant had sent an aide with an order for Lew Wallace, stationed forward and the Federal left held on grimly. At the edge of a peach orchard in Sarah Bell's field, the Confederate army commander, who wanted to be near the action, lay dead.

- Daniel, Shiloh, 206. Tuttle's men, of W.H.L. Wallace's division, were in position along the north edge of Duncan Field, on the western end of the so-called Sunken Road (recent studies have shown that the road was not three feet deep). His comment came as he watched the Confederates form up to attack his position.
- 2 About 11:30 a.m. Daniel, Shiloh, 188.
- 3 Stuart was wounded and turned over command to Colonel Thomas Smith, but as he was absent, Lieutenant Colonel Oscar Malmborg took temporary command of the brigade.
- Daniel, Shiloh, 206.
- Cunningham, Shiloh, 160. Lew Wallace said that he received the order at 11:30 a.m.
- 6 Jack D. Welch, Medical Histories of Confederate Generals (Kent, OH: Kent State University Press, 1995), 118-119.

